

## **LEGEND**

Towered airport with hard-surfaced runways greater than 8,069 feet long



Towered airport with hard-surfaced runways 1,500 and 8,069 feet long



Other towered airport



Nontowered airport with hard-surfaced runways greater than 8,069 feet long



Nontowered airport with hard-surfaced runways 1,500 and 8,069 feet long



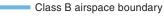
Other nontowered airport



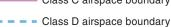
Nondirectional radio beacon



Very high frequency omnidirectional range/tactical air navigation (VORTAC) facility



Class C airspace boundary



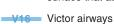
- Class E airspace boundary



Class E airspace with floor 700 feet above surface



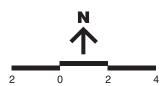
Class E airspace with floor 1,200 feet or greater above surface that abuts Class G airspace



TIIIT Restricted area boundary

Military operations area boundary

Special airport traffic areas



Graphic Scale in Nautical Miles

Figure 4-3 **AIRSPACE** 

FAR Part 150 Noise Compatibility Study Louisville International Airport January 2000



LEIGH FISHER ASSOCIATES